18 Clardon DUNNET BAY 69 Links of Old Tair Mounthalie Date Time Hill of Olrig 26 Brabsterdorran Mains Brabsterdorran North Watten Moss

Swarclett Wind Farm





Figure 5-3-4a Viewpoint 4 - B876 East-bound

Viewpoint Data

Grid Reference E321438, N965279 Elevation

52m AOD

Wireframe/Photograph

Height above ground

Camera and Lens Canon 5D Mark II with fixed 50mm lens

22/03/2022

11:42

Proposed Turbine Information

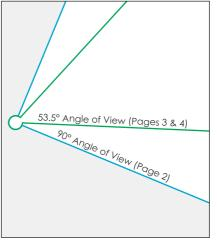
Hub Height 83.5m Blade Tip Height 149.9m

Predicted Visibility, Distance and Direction

Number of Turbine Tips Visible* Number of Turbine Hubs Visible Distance to Nearest Turbine 2.11 km Direction to Site Centre 186°

Key

Proposed Turbine Turbine in Planning Consented Turbine Turbine in Scoping Operational Turbine

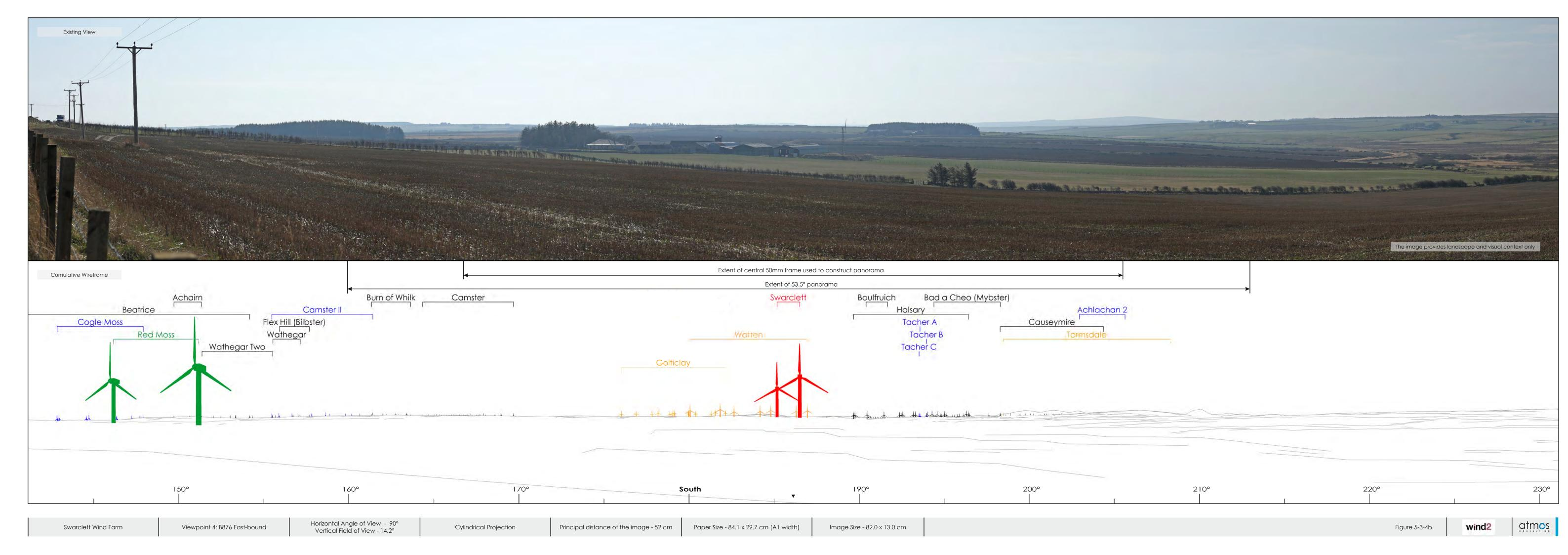





Tripod location











Swarclett Wind Farm

Viewpoint 4: B876 East-bound

Horizontal Angle of View - 53.5° Vertical Field of View - 18.2°

Planar Projection

Principal distance of the image - 81 cm

Paper Size - 84.1 x 29.7 cm (A1 width)

View flat at a comfortable arm's length. If viewing this image on a screen, enlarge to full screen height

Image Size - 82.0 x 26.0 cm

