

Swarclett Wind Farm





Figure 5-3-6a Viewpoint 6 - B874 West-bound

Viewpoint Data

Grid Reference E322706, N958076 Elevation 53m AOD

Wireframe/Photograph

Height above ground

Camera and Lens Canon 5D Mark II with fixed 50mm lens

22/03/2022

13:11

Proposed Turbine Information

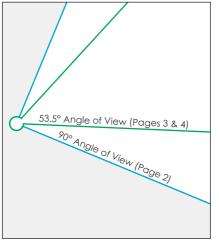
Hub Height 83.5m Blade Tip Height 149.9m

Predicted Visibility, Distance and Direction

Number of Turbine Tips Visible* Number of Turbine Hubs Visible Distance to Nearest Turbine 4.84 km Direction to Site Centre 343°


Key

Proposed Turbine Turbine in Planning Consented Turbine Turbine in Scoping Operational Turbine

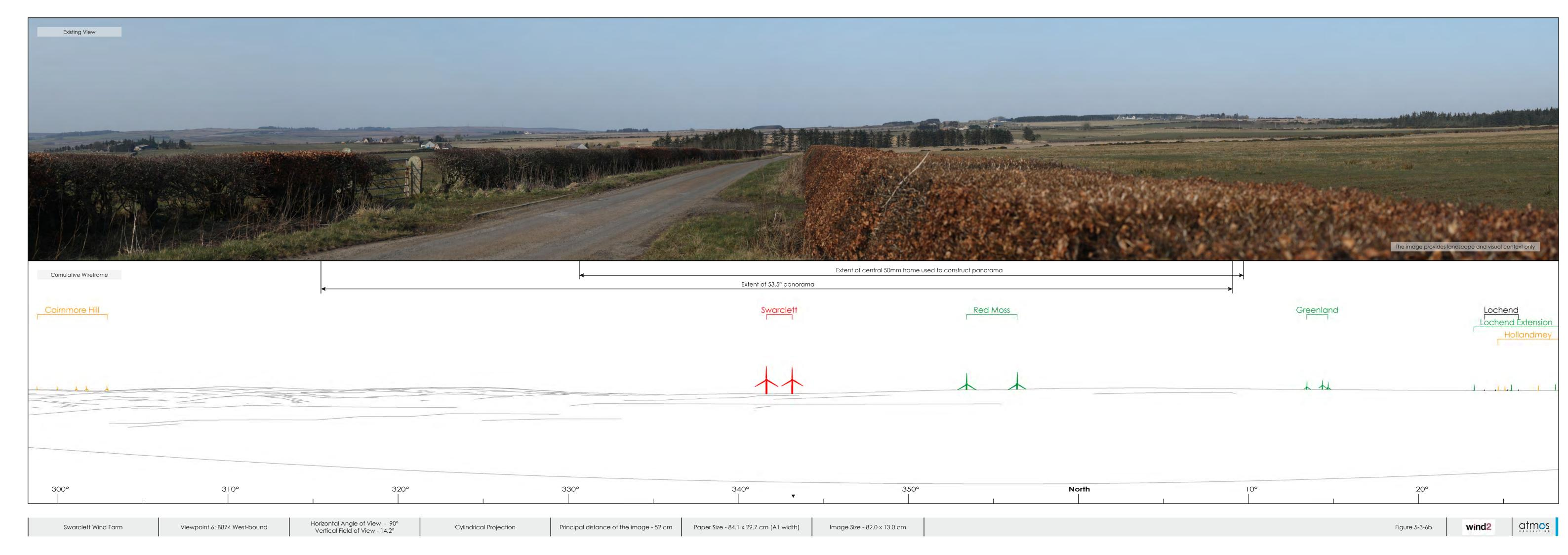


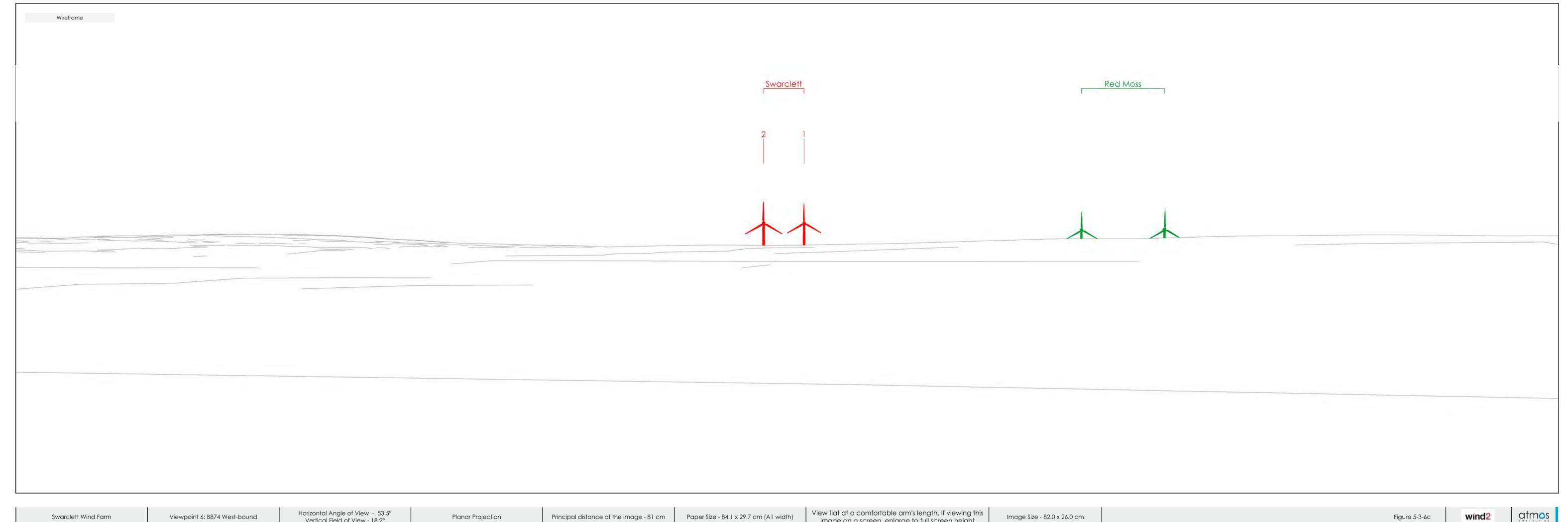


Tripod location









Horizontal Angle of View - 53.5° Vertical Field of View - 18.2° View flat at a comfortable arm's length. If viewing this image on a screen, enlarge to full screen height Paper Size - 84.1 x 29.7 cm (A1 width) Image Size - 82.0 x 26.0 cm Principal distance of the image - 81 cm



Swarclett Wind Farm

Viewpoint 6: B874 West-bound

Viewpoint 6: B8