

Swarclett Wind Farm





Figure 5-3-9a Viewpoint 9 - Loch Watten Picnic Spot

Viewpoint Data

Grid Reference E324725, N954937 Elevation 18m AOD

Wireframe/Photograph

Height above ground

Camera and Lens Canon 5D Mark II with fixed 50mm lens

22/03/2022

12:38

Proposed Turbine Information

Hub Height 83.5m Blade Tip Height 149.9m

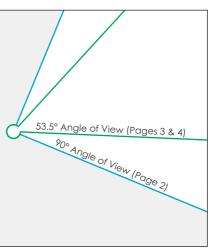
Predicted Visibility, Distance and Direction

Number of Turbine Tips Visible* Number of Turbine Hubs Visible Distance to Nearest Turbine

8.50 km Direction to Site Centre 346°

Key

Proposed Turbine Turbine in Planning Consented Turbine Turbine in Scoping Operational Turbine



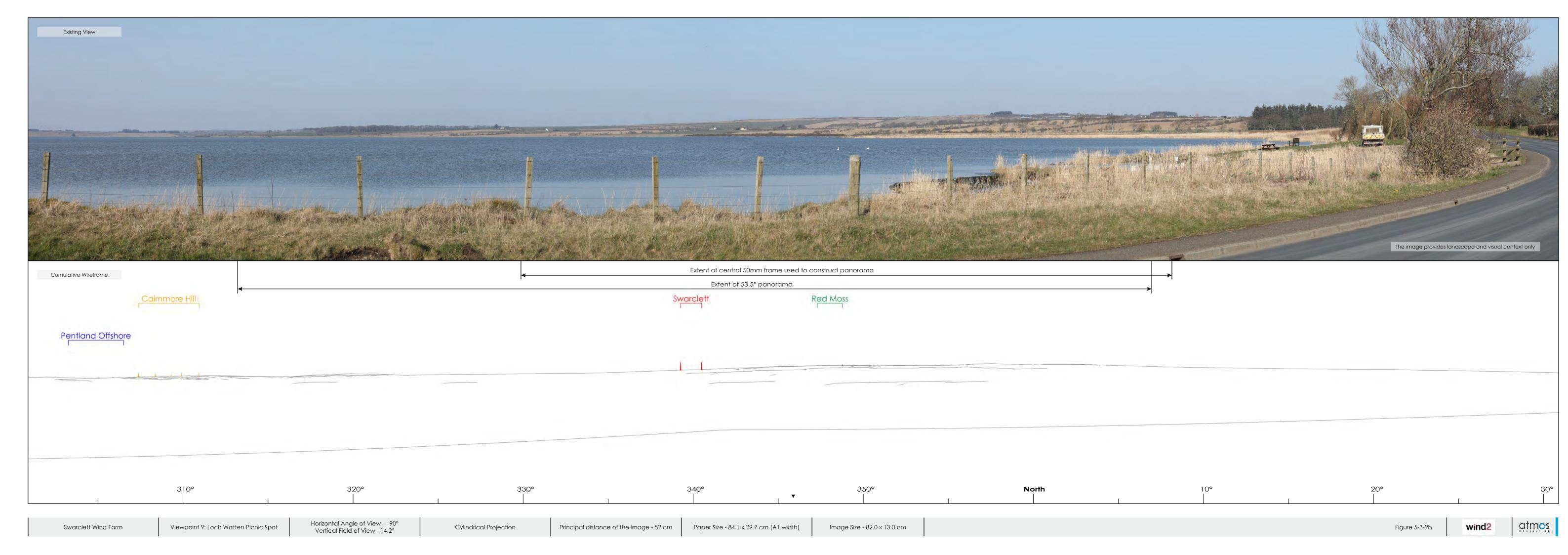


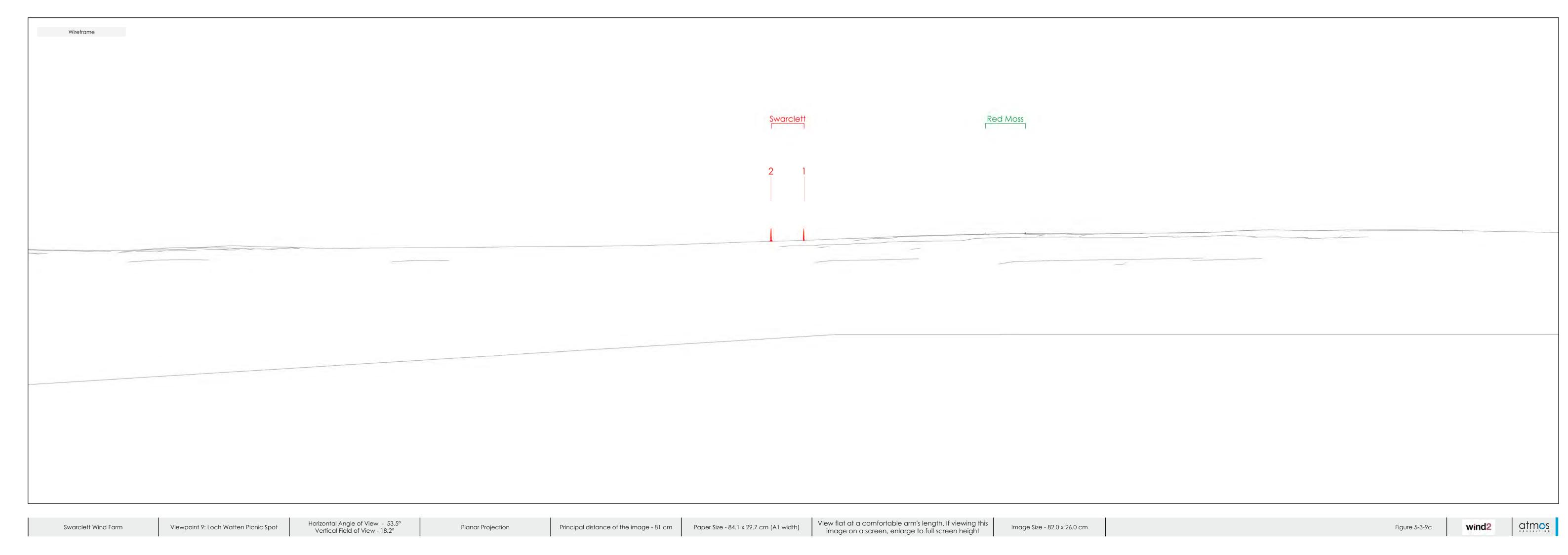
Tripod location





04/04/2024







Swarclett Wind Farm

Viewpoint 9: Loch Watten Picnic Spot

View flat at a comfortable arm's length. If viewing this image on a screen, enlarge to full screen height

View flat at a comfortable arm's length. If viewing this image on a screen, enlarge to full screen height