

Wireframes are generated using Ordnance Survey's Terrain 5 which do not take into account the screening effects of buildings or vegetation. \*Refers to the number of turbines for which blade tips can be seen rather than the number of individual tips seen from the viewpoint.

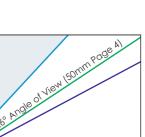
#### Swarclett Wind Farm





# Viewpoint 7 - Hill of Olrig

<b>ta</b> ce	E317506, N965619 139m AOD
a <b>otograph</b> e ground Lens	1.5m Canon 5D Mark II with fixed 50mm lens 28/07/2023 14:17
pine Information	
ght	83.5m 149.9m
ibility, Distance and Di rbine Tips Visible* rbine Hubs Visible learest Turbine ite Centre	<b>irection</b> 2 2 4.47 km 124°
oine nning	



Angle of View (75mm Pages 5 & 6



Tripod location







The images contained on this page and the following page are not representative of scale and distance from the actual viewpoint and show the wind farm development in its wider landscape context only.

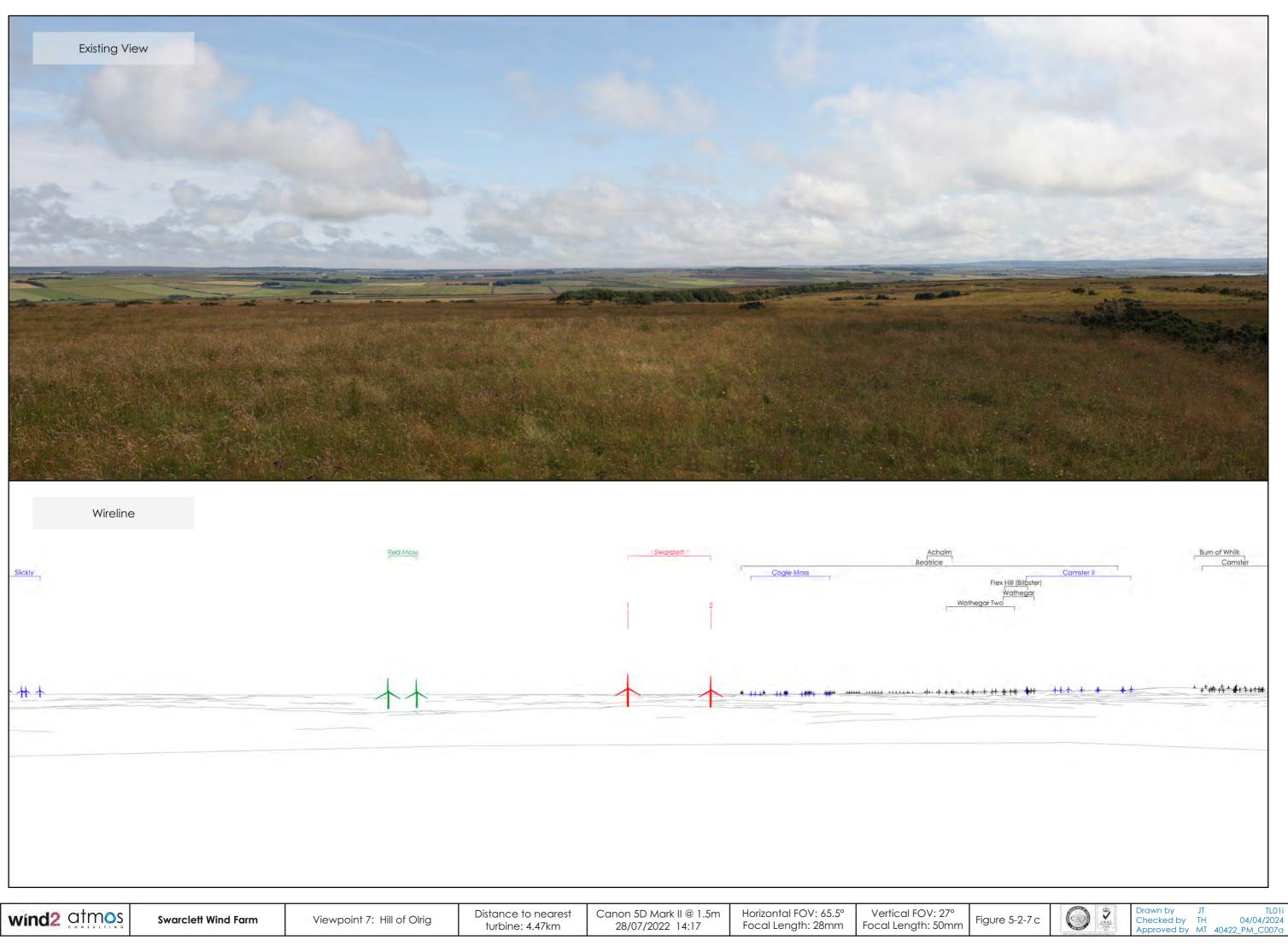
For empirical testing, the wireline image on the next page can be accurately assessed in the field when converted to a transparency. If viewed with one eye at a distance of 300mm from exactly the same location and height as the original camera lens, the image will fit the real landscape cues.

## IMAGES FOR LANDSCAPE ASSESSMENT

Figure 5-2-7 b



Drawn by TLO1i Checked by TH 04/04/2024 Approved by MT 40422\_PM\_C007a 04/04/2024





### IMAGES FOR VISUAL IMPACT ASSESSMENT

Figure 5-2-7 d



 Drawn by
 JT
 TL01i

 Checked by
 TH
 04/04/2024

 Approved by
 MT
 40422\_PM\_C007a



## IMAGES FOR VISUAL IMPACT ASSESSMENT


Figure 5-2-7 e



 Drawn by
 JT
 TL01i

 Checked by
 TH
 04/04/2024

 Approved by
 MT
 40422\_PM\_C007a



## IMAGES FOR VISUAL IMPACT ASSESSMENT

Figure 5-2-7 f

